Community Level Assessments of Climate Change and Variability

Arelia T. Werner and Trevor Q. Murdock wernera@uvic.ca and tmurdock@uvic.ca Pacific Climate Impacts Consortium May 28th 2008

Scientist Involvement in the Decision-Making Process CMOS 2008 - Kelowna, BC

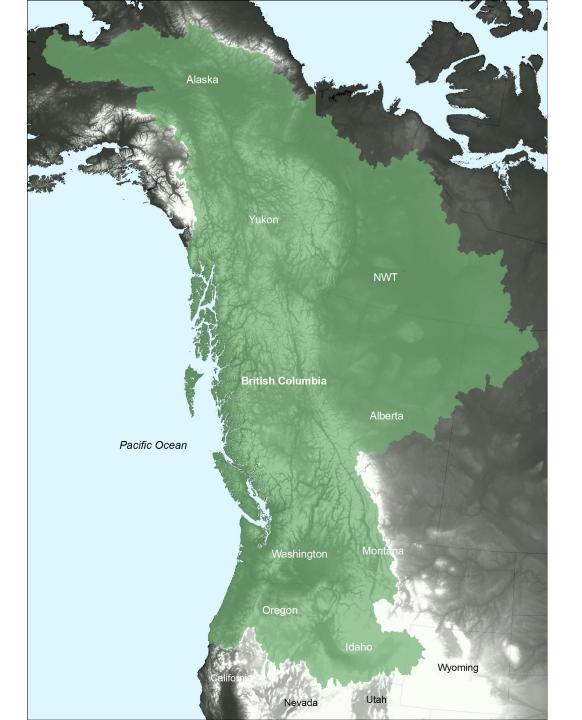




Pacific Climate Impacts Consortium

Vision

"...to stimulate collaboration between government, academe and industry to reduce vulnerability to extreme weather events, climate variability and the threat of global change. The consortium for climate impacts will bridge the gap between climate research and climate applications and will make practical information available to government, industry, and the public".



Pacific Climate Impacts Consortium

Methods

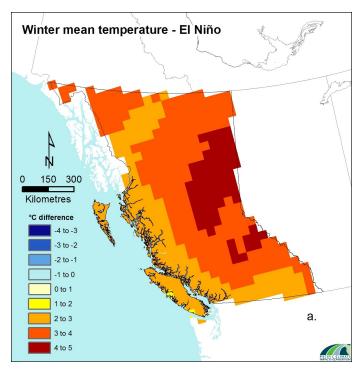
- Develop publicly available climate impact tools online
- Make our publications and presentations available online
- Stay up-to-date on the latest data, analysis techniques and model outputs
- Apply the latest techniques in our analyses and streamline the process for easy replication
- Provide R-packages
- Report at the community level
- Work to build the capacity of a community climate advocate
- Create output that are tailored to suit the needs of the community
- Present results in stand-alone reports with vivid graphics

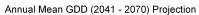
Community Assessment Projects

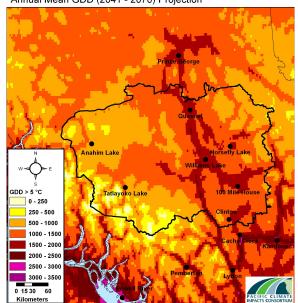
Project Area	Affiliated Community Group
Canadian Portion of the Columbia Basin	Columbia Basin Trust
Greater Vancouver Region	Metro Vancouver Regional District
Overview for all of BC	BC Hydro and the Ministry of the Environment
South Coast of BC	Robyn Sydney-Smith @ UBC
Whitehorse, YT	City of Whitehorse & Northern Climate Exchange
Cariboo-Chilcotin	Integrated Land Management Bureau Ministry of Agriculture and Lands
Dawson City, YT	Northern Climate Exchange
City of Vancouver	Sustainability Group
Prince George	UNBC and City of Prince George
Kimberly & Elkford (Columbia Basin)	Columbia Basin Trust Advisory Committee
North Coast of Vancouver Island	Raincoast

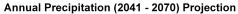
Climate Assessment Process

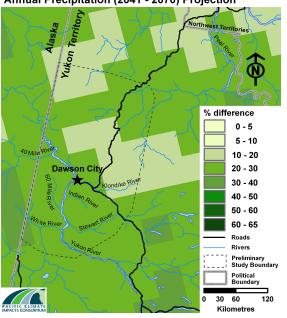
- Retrieve historical data (point and gridded)
- Evaluate trends
- Evaluate climate variability
- Demonstrate the range in GCM results
- Extract RCM and corresponding GCM data
- Display trends graphically
- Map trends, variability and projections
- Interpret findings
- Collaborate with climate advocate to write report



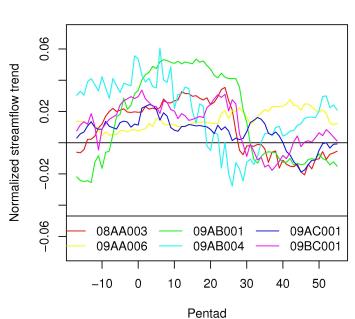


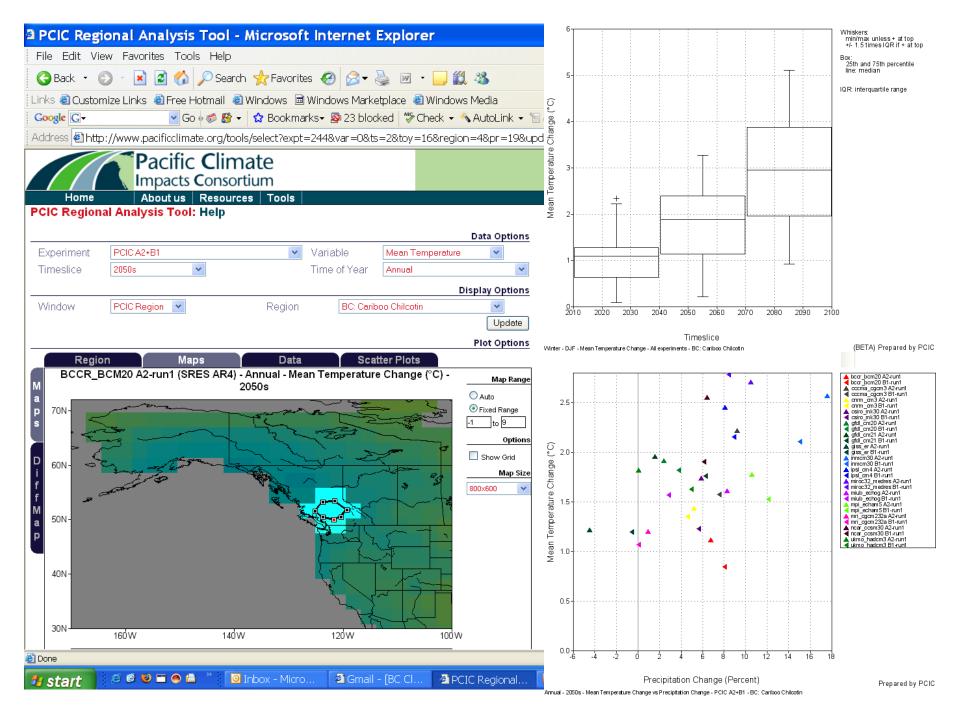






Whitehorse





Challenges

- Disconnect between climate science researchers and the engineers and planners who have to apply this information
- Data on extremes is not readily available at the local level
- The Regional Analysis Tool (RAT) is currently not easily accessible to planners or engineers
- The concept of climate change versus climate variability remains hard to communicate due to a lack of unity on the topic in the scientific community

Future Directions

- Workshop with engineers and planners
- House and manage RCM outputs to assess uncertainty
- Hire a staff person at PCIC who will be responsible for downscaling
- Add functionality to RAT that reduces choices on scenarios and is more user-friendly
- Stay plugged in to work being done on selecting climate models (RCMs) that can replicate climate variability

Thank you

For more information

www.PacificClimate.org





PCIC Partners





Environment Canada Natural Resources Canada



























Licence / License

This work is licensed under a Creative Commons Attribution 2.5 Canada License:

http://creativecommons.org/licenses/by/2.5/ca/



Cette création est mise à disposition sous un contrat Creative Commons:

http://creativecommons.org/licenses/by/2.5/ca/deed.fr_CA